



Flintshire County Council, County Hall, Mold, Flintshire, CH7 6NF.

Chief Officer: Mr Andrew Farrow

Legend



Planning Application Site



Adopted Flintshire Unitary Development Plan Settlement Boundary

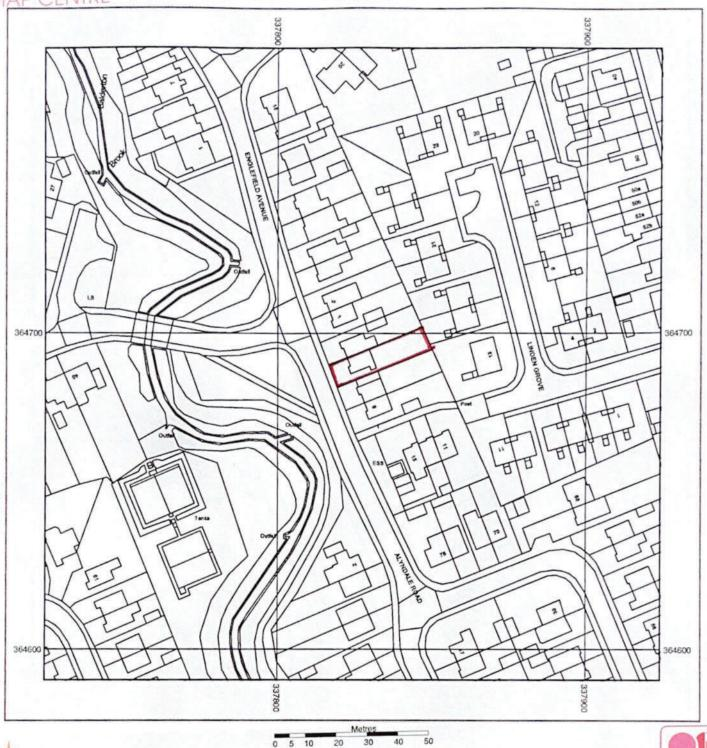
This plan is based on Ordnance Survey Material with the permission of the Controller of Her Majesty's Stationery Office. © Crown Copyright. Unauthorised reproduction infringes Crown Copyright and may lead to prosecution or civil proceedings. Licence number: 100023986. Flintshire County Council, 2021.

Map Scale 1:1250

SJ 3764 OS Map ref

62917 Planning Application







Supplied by: National Map Centre License number: 100031961

License number: 100031961
Produced: 09/03/2021
Serial number: 22493

5 ALYNDALE ROAD SALTNEY CHESTER CH4 8UG

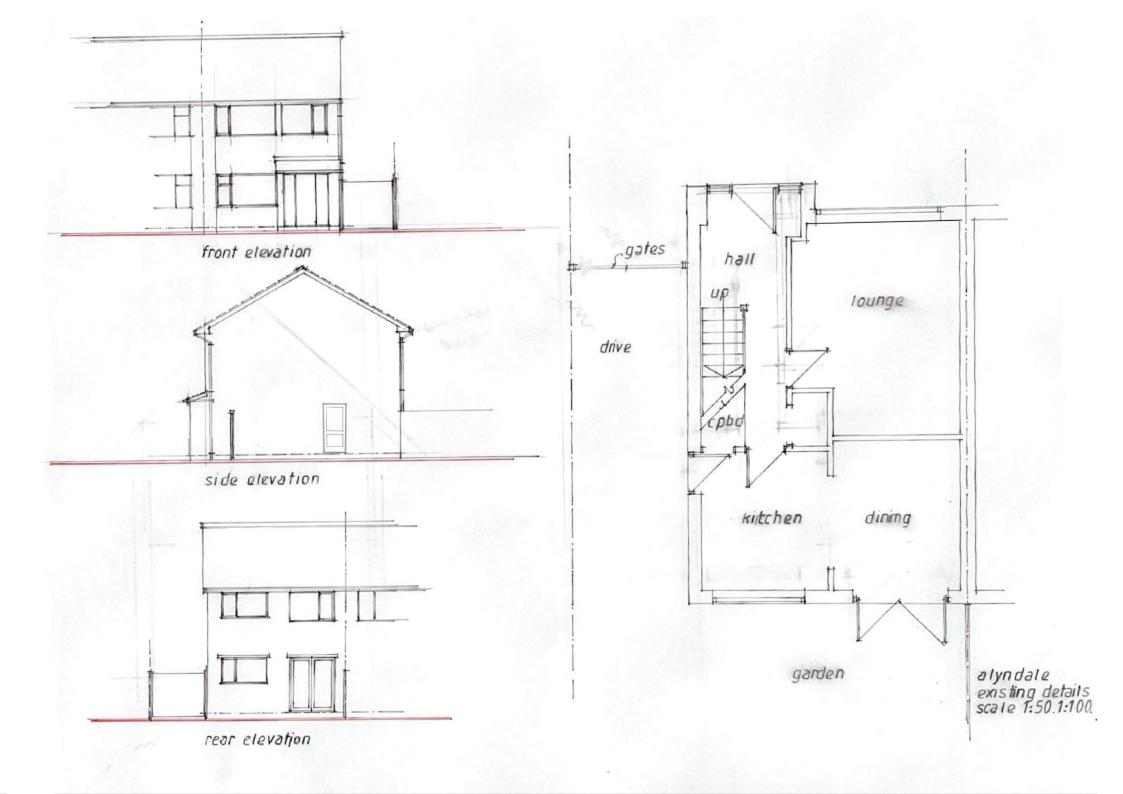
Scale: 1:1250

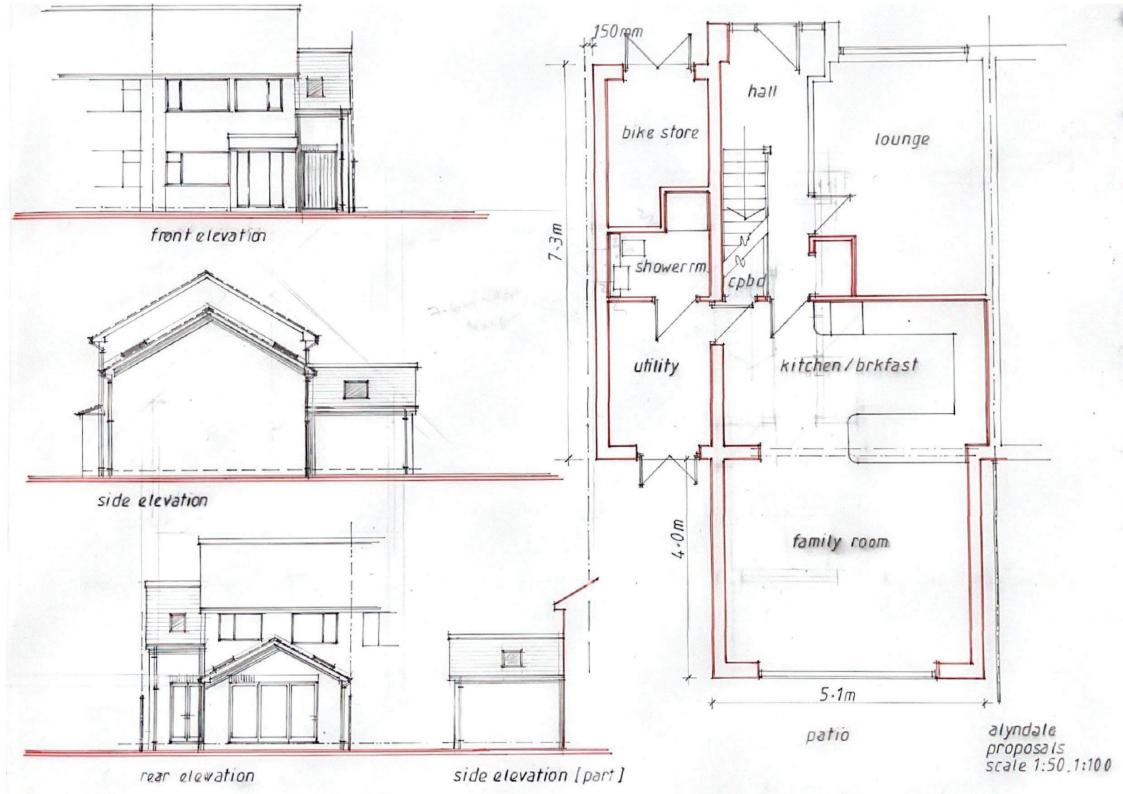
Map data

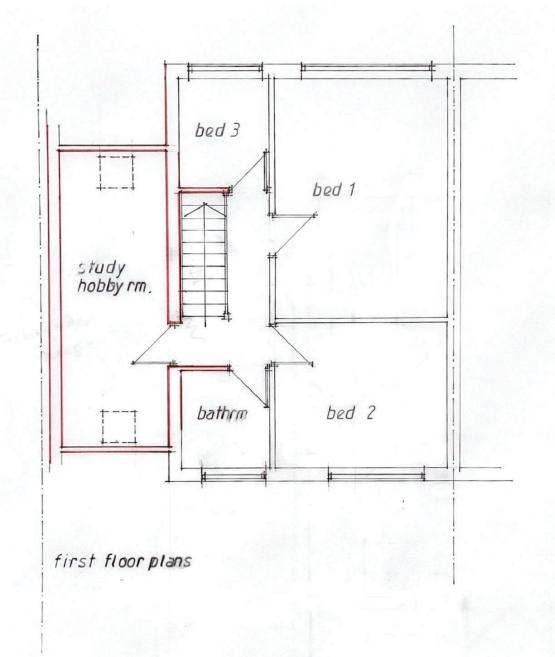
Plot centre co-ordinates: 337824,364690

Download file:

Project name: Alyndale 1250







alyndale proposals scale 1:50,